







Harvard University

Enterprise Research Campus (ERC)

Boston Civic Design Commission (BCDC)
March 6, 2018

Agenda

- Plan Overview
- BCDC Discussion & Plan Modifications
- Open Space Framework

Proposal / BCDC Alternates


Principles to Carry Forward

ERC Planned Development Area (PDA) Master Plan

Zoning Overlay for 14 Acres

Floor Area Ratio (FAR) increase in Allston Landing North EDA

Does not give right to build a specific building



Future Steps

Planned Development Area (PDA) Development Plan


Large Project Review

ERC Framework Plan

Supporting district context

Living document that will be updated over time

Beyond geography and time frame for which the University is seeking formal approval



3

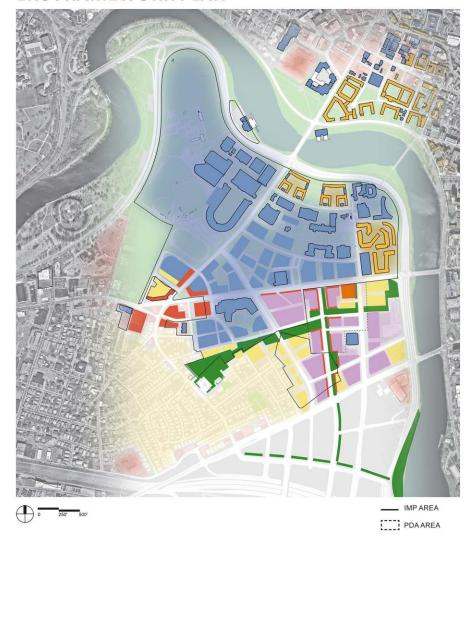
IMP LONG-TERM PLAN

- IMP AREA ACTIVE GROUND FLOOR FOCUS RESIDENTIAL HARVARD INSTITUTIONAL HARVARD RESIDENTIAL HOTEL & CONFERNCE CENTER

OPEN SPACE

ENTERPRISE RESEARCH CAMPUS

ERC FRAMEWORK PLAN



IMP 10 YEAR PLAN PROJECTS

IMP AREA ACTIVE GROUND FLOOR FOCUS

BCDC - DRAFT

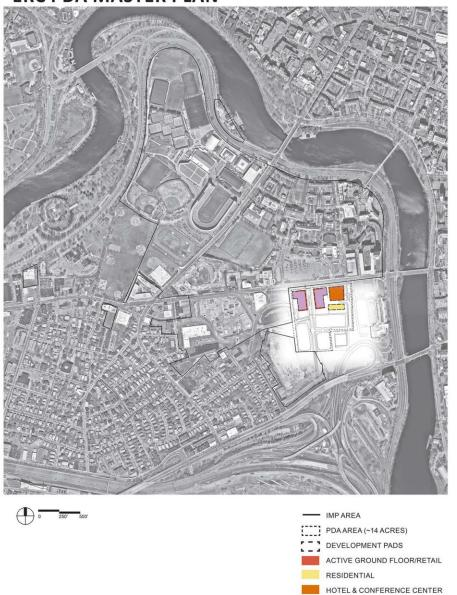
RESIDENTIAL

HARVARD INSTITUTIONAL

HOTEL & CONFRENCE CENTER

HARVARD RESIDENTIAL

ERC PDA MASTER PLAN

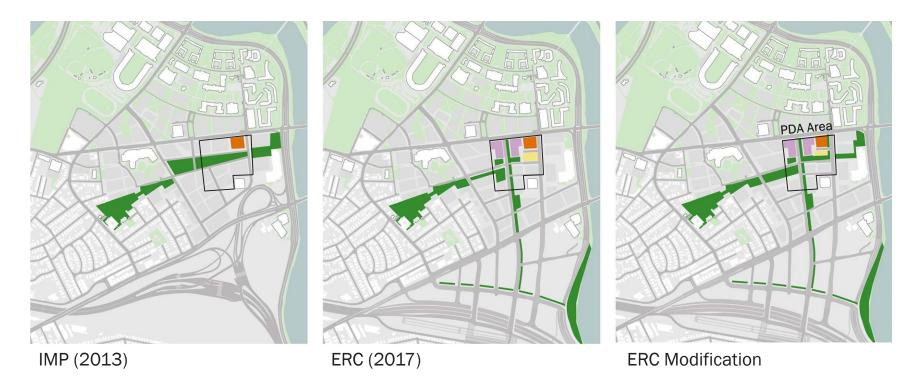


OFFICE/LAB

INTERIM SURFACE PARKING

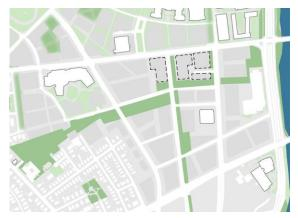
Harvard University 3/26/2018

Open Space Framework

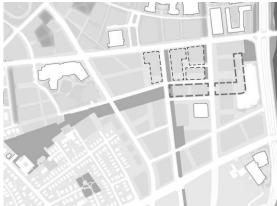


- Approximately two acres added
- Connection to Riverfront at Western Ave/Soldiers Field Rd added
- Commits to a standard of 20% of the total developable land area as publically accessible open space

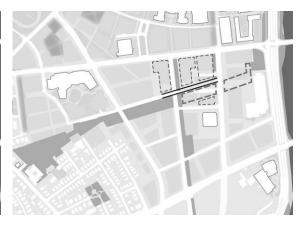
Open Space Framework







BCDC Concept "Shift South"

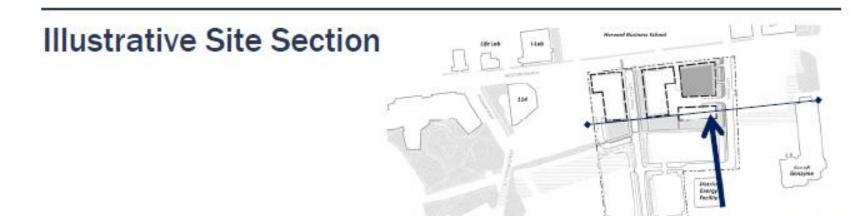


BCDC Concept "Straight Science Drive"



Greenway Planning Principles

- Unlock and connect a currently impenetrable and unused tract of land.
- Connect to district and regional open space networks.
- Create a legible and continuous open space corridor for community, public and civic use including recreation, walking paths and bicycle routes. In the near-term seek to provide protected bicycle routes to the riverfront at Western Avenue.
- Intersect the areas of the Greenway with the public realm to provide opportunities for activation in a variety of civic spaces.
- Advance the planning principles of the sequenced open space plan in each PDA development plan and project when seeking approvals.





VIEW NORTH

BCDC Subcommittee DRAFT Harvard University 2/27/18 1

Enterprise Research Campus - Transformation







